# **E-learning in land Record Information System**

# **RITU AHLAWAT**

**KEYWORDS:** AgriKiosks, GPS, Computerised Land Record Information, Cadastral maps, Community

Summary: As land administration has always remained a challenging task both for planners and managers therefore development of accurate and easy to use software particularly for farmers is chosen as main focus of theme. Transferring and updating of records from traditional cloth map (cadastral maps) data base is one of the task taken up by various state governments in India.

An accurate mapping with the help of GPS at micro-level by volunteers and students will be demonstrated here for a village in Kumaon Himalayan belt. Officials at tehsil level maintain computerized land ownership record and villagers can see a reference copy of the same at internet under Devbhoomi project. Agrikiosks have also been setup in various states where farmers can get information on prices, seeds and all other information related to crops just by touch of screen in various languages. Now, the task is to link up this project on a real-time monitoring basis with the availability of high resolution CARTOSAT satellite images and integrate it with plot-wise GIS system. However, rural community will get benefit only when it is easily available through EDUSAT or Land kiosks in regional languages. Neighbourhood GPS based mapping by school children in rural areas has already generated interest in selected areas. International cooperation along with professional development scope is sought in this field of e-learning in land administration and surveying.

## INTRODUCTION

In present day land record systems, a number of records are being maintained in India at the village, tehsil and district levels as in statement of land holdings, land revenue, rental cropped areas and land use pattern. There are more than 20 registers that are being maintained by Revenue Department. The number of registers varies from State to State though.

Principal records being maintained are

(1) Village map (Cadastral map): A pictorial form showing the village and field boundaries;

(2) Field book or 'khasra' which is an index to the map, in which changes in the field boundaries, their area, particulars of tenure-holders, methods of Irrigation, cropped area, other uses of land etc. are recorded.

(3) Records of Right, also known as 'khatauni', which records the names and classes of tenure of all occupants of land.

Ritu Ahlawat E-learning in land Record Information System

In 1985 it was resolved in Conference of Revenue Ministers to computerize Land Records on pilot basis. The Ministry of Rural Development (MRD), Government of India, took the initiative to identify the deficiencies in the present systems of revenue administration and Land records. It provides funds to States for utilizing IT as a remedial tool to build Land Information System. The 100% Centrally Sponsored Scheme on Computerisation of Land Records (CLR) was started in 1988-89 with the intention to remove the problems inherent in the manual system of maintenance and updating of Land Records to meet the requirements of various group of users. It began as a pilot project in eight Districts/ States viz; Rangareddy (A.P.), Sonitpur (Assam), Singhbhum (Bihar), Gandhinagar (Gujarat), Morena (M.P.), Wardha (Maharashtra), Mayurbhanj (Orissa), and Dungarpur (Rajasthan). It was decided that efforts should be made to computerise core data contained in land records, so as to assist development planning and to make records accessible to people/ planners / administrators. Further, the scheme was extended to other districts as well. When the scheme was reviewed in 1993-94 it was observed that States were finding it difficult to sustain the project due to non-availability of skilled manpower, hardware maintenance etc. So, it was decided to use National Informatics Centre's (NIC) infrastructure and network. NIC upgraded its district centres with latest hardware and software and States were requested to allocate one room near NIC district centre to start data entry.

The Computerisation of Land Records (CLR) could safely claim to be the first initiative of E-Governance in India, at the Grass-root level. Subsequently the Central & State units developed a new system comprising ROR, Mutation and customised Query module and several utilities for data porting, validation and verification on Windows platform. NIC is extending technological support towards operationalisation at Taluk level. Implementation of such a large system in terms of number of sites and related non-technical issues, could be no less than solving a puzzle. Notwithstanding these issues, NIC state units realised distribution of computerized record of rights to common public in quite a few states. As of now CLR project is being implemented in 569 districts out of about 599 districts in the country. The Govt. of India has provided Rs. 3.80 lacs per Tehsil/Taluk for installation of hardware and software in 2426 Tehsils/ Talukas out of about 6000 in the country. Since inception MRD has released financial assistance of about Rs. 215 crore for computerization of Land records to the states/ UTs. (DLR, 2000).

Another e-learning based successful experience in agriculture is that of ITC Ltd. Company in India. Its Agri Business Division, one of India's largest exporters of agricultural commodities, has conceived *e-Choupal* as a more efficient supply chain aimed at delivering value to its customers around the world on a sustainable basis. The e-Choupal model has been specifically designed to tackle the challenges posed by the unique features of Indian agriculture, characterised by fragmented farms, weak infrastructure and the involvement of numerous intermediaries, among others (ITC web portal).

However, gaps at implementation stage can be identified by real usage at field level. Therefore, an attempt was undertaken in this demonstration to see the effectiveness of IT and e-learning at grass root level.

Sharing Good Practices: E-learning in Surveying, Geo-information Sciences and Land Administration FIG International Workshop 2008 Enschede, The Netherlands, 11-13 June 2008

#### STUDY AREA

In order to study the real usage and level of awareness of e-learning about land resources among farmers, students and locals, a field visit was undertaken to villages and city in Kumaon Himalayan region. The area falling under Hilly state of Uttarakhand in India, is bordered on northern and eastern side by glaciers of Himalayan region along Nepal border, terai belt in south and continuation of Indian Garhwal Himalayan belt on western side. The representative areas of study – Bhimagar and Kundeshwari village are covered by Kashipur tehsil of Udhamsingh Nagar district and Nainital city in Nainital district respectively. Thus a comparison of different aspects of land resource mapping in foothill plains of Terai belt and Hill station of Nanital was attempted.

#### METHODOLOGY

The study is primarily based on primary data collected during field survey with the help of simple hand held Garmin e-trex vista GPS, Google earth images, questions and interaction with villagers. The information was also gathered from tehsil office to see the real implementation of land record information project vis-à-vis conventional land records. Office records about land and farmers therein were surveyed. It was compared with web based and real records. A sample field plot was prepared with the help of GPS whereby 145 waypoints were recorded along different routes of agricultural fields, lakes and hills. Then, data was transferred to computer in MAP SOURCE software and with help of GPS converter KML file was imported into Google earth image to overlay routes. A contour map was generated to plot 3-D picture of Hilly track in SURFER.

#### **RESULTS AND DISCUSSIONS**

Web based information on DevBhoomi project in Uttarakhand showed a quite satisfactory interactive query based results in both English and Hindi. First, a district has to be selected-Udhamsingh Nagar in the present case (Fig.1) followed by tehsil Kashipur (Fig. 2). Then a window for owner-wise information on various individual records can be displayed (Fig. 3). A visit at Kashipur tehsil office confirmed that the farmers and locals are at ease now about getting real copy of their land record rights just by paying Rs. 10/- at tehsil office (Fig.4). Demand for these copies is high as was observed by long queues. However, representative format as shown below helps them to understand and get it rectified in case of updates or disputes about land records in an effective transparent manner.

Further, village total and codes also be known for mapping and totaling of land records as shown here in case of Kundeshwari village (Fig. 5 to 7). All these web based queries could be easily by students themselves after explanation by farmers and officials. Now, this land record information system can be linked with any GIS software for plot-based spatial query which will all the more useful to villagers.

Sharing Good Practices: E-learning in Surveying, Geo-information Sciences and Land Administration FIG International Workshop 2008 Enschede, The Netherlands, 11-13 June 2008



## Fig 1. Land Record Right Query (District)- First Web Window



Fig 2. Land Record Right Query (Tehsil)- Second Web Window

Ritu Ahlawat E-learning in land Record Information System

Devbhoomi - Microsoft Internet Explorer			
जिला:ऊधम सिंह नगर तहसील	:काशीपुर	Apr 14, 2008	
खतौनी			
गाँव का नाम: कुण्डेश्वरा	🗸 योट	ने Keypad	
अपना विकल्प चुनिये: 🔿 बाता संख्या के द्वारा 📀	नाम के द्वारा 🔿 गाटा संख्या	के द्वारा	
नाम खोजे जिसको खोजना च	शहते है		
नाम/खाता/गाटा संख्या:	खोजे Keypad		
गोविन्द बल्लभ पंत शिक्षा	×		
भाग: 💿 भाग-1 🔿 भाग-2			
बाता सँख्या बातेदार का नाम	पिता/पति/संरक्षक का नाम	बातेदार का पता	
<u>00068</u> गोविन्द बल्तभ पंत शिक्षा स	मिति काशीपुर		
			निकास

Fig 3. Land Record Right Query (Village)- Third Web Window

🕘 Devbho	omi - Microsoft Internet	Explorer							E			7 🗙
म्वाता म्वतौ नी क्रम संस्वा	म्वातेदार का नाम	हिता/प्रति/ संरथक का वास	विवास स्थाव	ALE	भौसिक अधिकार बारक्ष होने का फसली वर्ष	म्वाते के इत्येक बाटे की म्वसरा संस्ट्या	ाल्वेक म का खेलक (है)	त इ. गतौ री	गतेमातेदार सिद्धास देव गव्सावमुजा 1 वरी वा मिद्वमान	इरिवर्तन सम्बदन्धी आज वा उसका सारांग, उनकी संस्था तथा दिवांक सहित और जन्म देवे वाले अधिकारी का षद	टिम्बनी	
1		2			3	4	;	ş	6	7-12	13	
श्रेणी:	4-क उ.प्र-अधिकतम जोत सीम	॥ आरोषण अधि अल्तर्गत अर्जित की गई अ	लिरिक्त भ्रूमि -(क)जो उ	ा जोत सी आ अ <i>के</i> उपचल्ध	केअधीन अल्लरिम अ	र्गीय केलिये पट्रे	द्वार झ				20	
00068	गोविन्द बल्लक्ष पंत शिक्षा	समिति काशीपुर			ជ្1405ឆ0	1111	0.2800	14,0000	1413	३ छ0 - ल्या0स0कले0 प्रथम श्रेणी/ उपजिलाधिकारी	वादंस025/1	
					ų1405	96	5,4330	271.6500	) काश	पुर के दुरस्ती काणजाल वाद सं0 25/1 (03-04)	वादंस025/1	
					ų1405	97/2	0.1030		अन्त	र्जल धास ३३/३९ ३०४०४२० स्व अधिनियस आणेद्व	वादंस025/1	
					ų1405	99/1	0.0240		30-0	01-06 के अनुसार व्य0 e0 97/1 रकवा 0.767कू0 के से	वादंस025/1	
					141100	97/1f#	0.2310	11.5500	रकच	(0.231≩0 के स्थान पर 529≹0 भूमि घिष्मा विभाग	वादंस025/1	
											वादंस025/1	
									केल्ट्र	ोय विव्वालय काशीपुर के नाम से प्यारिज कर	वादंस025/1	
									प्रार्थी	ण्णेवीविन्द बल्लभ पन्त शिक्ष समिति काशीपुर का	वादंस025/1	
									नास	दर्ज किया जाये ऱ्0य0आर0के0 7-03-06	वादंस025/1	
											वादंस025/1	
											वादंस025/1	
				Ŧ				_			वादंस025/1	
	*				कुल बाटेः	5 कुला	<b>a</b> : 6.0710	303.550	0 57.00			
		उक्त ऑक	' मात्र अवलोकन हेतु	,है , उद्धरण की प्रमाणि	१त प्रति तहसील भ्	लेख करूप्यूट	र केन्द्र - का	शीपुर से प्र	ास प्रास की जा	सकती है	2	
<												

Fig 4. Land Record Right Query (Plot)- Fourth Web Window

)evbh	oomi -	Microsoft Internet Explorer					_ 6
		भूमि-वार गाँव की संकलि Nov 22,2007 तक प्राप्त ऑक्डो पर आ		नूचना			
) भ	ाग-1	○ भाग–2					
जिल	: জখ	म सिंह नगर <b>तहसील</b> ः काशौपुर	Apr	14, 2008	भ	ागः 1	
गाँव	का ब	नाम: कुण्डेश्वरा 💌	या 📘	योजे निव	कास		
		गाँवः कुण्डेश्वरा					
क्रम सं	श्रेणी	भूमि प्रकार	कुल खाते	कुल खातेदार	कुल गाटे	कुल क्षेजफल (हे०)	कुल राजस्व
1	1	ऐसी भूमि, जिसमें सरकार अथवा गाँवसभा या अन्य स्थानीय अधिकारिकी जिसे1950 ई. के उ. प्र. ज. वि.एवं भू व्य. अधि. की धारा 117क के अधीन भूमि का प्रबन्ध स्	0	0	0	0	(
2	1-क	भूमि जो संक्रमणीय भूमिधरों केअधिकार में हो।	57	65	75	93.2550	1856.95
- 3	1क (क)	रिक्त	0	0	0	0	(
4	1-ख	ऐसी भूमि जो गवर्नमेंट ग्रांट एक्ट केअन्तर्गत व्यक्तियों के पास हो ।	0	0	0	0	(

Fig 5. Land Use Query by All Records (Village)- Fifth Web Window

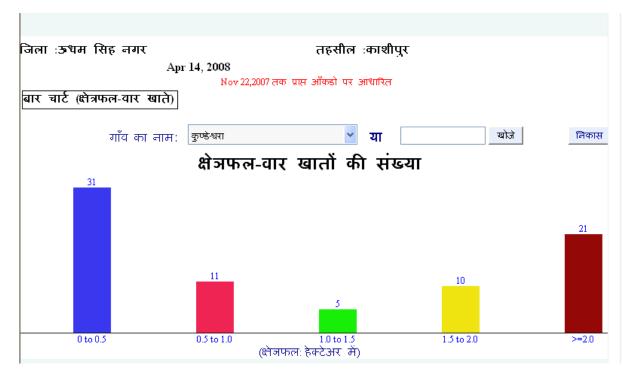


Fig 6. All Land Records by Area (Village)- Sixth Web Window

Ritu Ahlawat

E-learning in land Record Information System

6/12

Devbhoomi - Microsoft Internet Explorer									
	-		ाकृत गाँव ह प्राप्त आँकडो प		नक्षिंस विव	वरण	निकास		
⊙ भाग–1 जिला∵	. <b>ंभाग</b> - ज्धम सिंह नगर	_	Δ	pr 14, 2008	;	भाग: 1			
	. गाँव का कोड				कुल खातेदार		कल राजस्व		
1	80030104007	-	1415-1420	274	377	337.8540	4761.35		
2	80030104008	सरवर खेडा	1411-1416	1026	1385	1132.7910	12587.05		
3	80030105001	रजपुरा रानी	1412-1417	186	248	362.5700	7369.08		
4	80030105002	0	1412-1417	182	326	287.2860	5536.61		
5	80030105003	बरखेड़ा राजपूत	1415-1420	88	140	335.1240	5319.05		
6	80030105004		1413-1418	59	66	230.8840	949.40		
7		दभोरा मुस्तहकम	1414-1419	412	673	663.5230	12675.00		
8		दभोरा ऐहतमाली	1410-1415	811	1117	943.4470	17030.25		
9	80030105007		1411-1416	72	124	193.7080	3888.20		
10	80030105008	सीतारामपुर	1413-1418	171	241	240.6150	4815.50		
11		रामनगर काशीपुर	1411-1416	79	86	156.2550	1238.80		
12	80030105010		1412-1417	78	89	114.2850	2015.35		
13	80030105011	0	1410-1415	40	56	64.5990	1160.85		
14	80030105012		1412-1417	197	246	557.3040	9636.00		
15	80030105013		1409-1414	277	329	422.7100	8251.40		
16	80030105014	प्रतापपुर	1415-1420	190	235	232.1580	4447.10		
17	80030105015	9	1413-1418	71	97	103.0310	1985.45		
10	20020105016	\ \	1400 1414	105	105	201 7270	1797 00		

#### Fig 7. Village-Wise List of Computerized Land Records (Tehsil)- Seventh Web Window

Another exercise of land resource mapping was undertaken at various locations in Kashipur tehsil. A GPS based route map when plotted on Google earth satellite image for a linear path among agricultural fields in Bhimnagar village wherein all waypoints were denoted as LF1... and RF1... on left and right side respectively (Fig.8). Similar plotting was done for lakes-Dronsagar and Girital at Kshipur tehsil to map their polygon of almost rectangular tracts. Waypoints were denoted by different codes enroute for various turns (Fig. 9 and 10). However, there was error in first plot in case of Dronsagar.

It generated enough interest among school kids especially who with little training can plot their neighbourhood in an accurate manner. Nowadays various agrikiosks have been set up for farmers wherein these maps can used as supplement or a separate land kiosk may be opened for these records to be made available. It can help village community in making informed decisions while making demands and implementation of project. At present wide disparities were found in two villages of Kundeshwari and Bhimnagar. The latter lagged mainly on account of accessibility and frequency of transport service. A GPS based accurate mapping when integrated with high resolution CARTOSAT Indian Satellite image and GIS platform can help in proper spatial integration based route planning.

Sharing Good Practices: E-learning in Surveying, Geo-information Sciences and Land Administration FIG International Workshop 2008 Enschede, The Netherlands, 11-13 June 2008



Fig. 8: A GPS Plot of Agricultural Fields at Bhimnagar Village



Fig.9: A GPS Plot of Girital at Kashipur



Ritu Ahlawat E-learning in land Record Information System

8/12

#### Fig. 10: A GPS Plot of DronSagar at Kashipur

A GPS based curvilinear path in case of hilly terrain of Nainital turned out to be most treacherous but was quite meaningful as altitude variations were reflected. 42 waypoints stating with N code for various turns of highest Naina peak (Fig. 11) and 28 waypoints stating with T code for Tiffin Top were saved (Fig. 12). Naini Lake could be easily seen from Tops but the route undertaken in both the cases turned out to be longest. The results of navigation without local guidance and detailed maps showed real field level experience of difficulty in taking readings for forested tract especially at Lands End point in case of Tiffin Top and rains while climbing Naina Peak. Then, entire track logs could not be appropriately saved due to usage of so many batteries of GPS. However, when this mapped route is revisited then improvements would be easy next time.

These GPS readings when converted into ASCII files can be used to generate contour maps (Fig.13) and digital elevation models for scientific purpose also. A 3-D plot of one way track of Tiffin Top clearly shows the sudden decline of slope towards western side (Fig.14). That point is called Lands End wherein land appears to finish suddenly.



Fig. 11: A GPS Plot of Naina Peak at Nainital

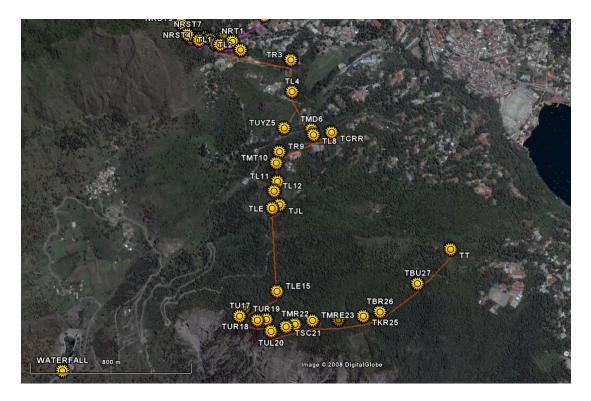
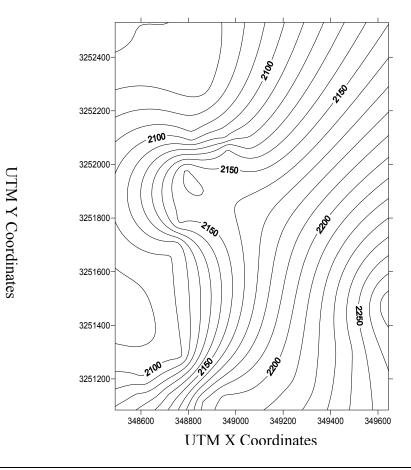


Fig. 12: A GPS Plot of Tiffin Top at Nainital



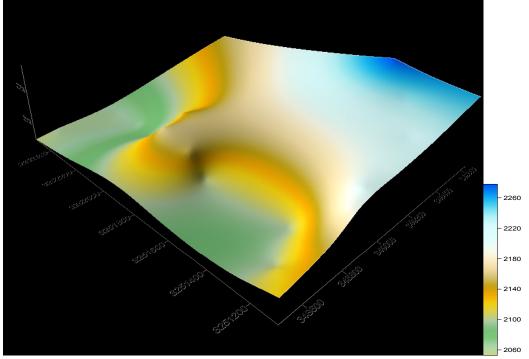


Fig. 13: Contour Plot of Tiffin Top (Western Side) from GPS Readings

Fig. 14: Three-Dimensional Plot of Tiffin Top (Western Side) from GPS Readings

## CONCLUSION

The experience of e-learning in land record information system is yet to gain momentum. But it has already made inroads in villages. Plot-wise integration of land record into GIS based farm level query has been on pilot basis in few cases due to cost and manpower constraints. Once the entire data set in put on computer, the updation can be easily carried out by volunteers and group of school children with little training. The hardware and software would be of immense use only when they are used for empowerment and implementation. Therefore, e-learning has a major role to play not only in the actual utility of land survey and collection of information but also for making informed decisions.

#### ACKNOWLEDGEMENTS:

My sincere acknowledgements are due to officials at Kashipur tehsil, all villagers of Kundeshwari and Bhimnagar who cooperated at the time of field survey. I am grateful to all my enthusiastic undergraduate students who joined the GPS survey team amidst hot sun in September.

#### **REFERENCES:**

- 1. Department of Land Records (DLR), Ministry of Rural Development (2000). "E-Governance Success Story", *NIC Informatics* Magazine, Vol 10, No. 3.
- 2. <u>www.itcportal.com</u>, <u>www.echoupal.com</u>

#### **BIOGRAPHICAL NOTE:**

Working as Lecturer in Geography for past 10 year at Undergraduate college of University of Delhi, Also working as Associate NCC Officer of College

Published two research papers in NAGI Journal and was presented best researcher paper Young Geographer Award,

Member of various societies – Association of Geographical Studies (AGS), Univ. of Delhi; National association of Geographers of India (NAGI), Delhi; Indian Science Congress Association, Kolkatta, Indian Association of Hydrologists, Roorkee; International Association of Hydrological Sciences, U.K.

#### **CONTACT ADDRESS:**

Dr. Ritu Ahlawat Senior Lecturer (Geography) Miranda House University of Delhi Delhi-110007

E-mail: ritu\_ahlawat@yahoo.com, rahlawat@mh.du.ac.in